
SITE INSPECTION - RESIDENTS MEMO



FH Reference: 125592	Project : Berryhill Landslip Remedial Works	Date of Site Visit: 6/12/2019
Mansfield District Council (MDC) have appointed Fairhurst to undertake regular site inspections of the quarry wall between completion of the emergency response works (w/e 24 th November 2019) and the commencement of the permanent works in this portion of the quarry in early 2020.		
During a recent inspection on Friday 6^{th} December 2019, the weather was overcast with persistent drizzle and heavier showers at time.		
A photographic record of the quarry has been collated and is being updated on inspection and no obvious visible changes have been noted from the previous site visit (29/11/2019). No further noticeable debris was noted in the rock trap at the toe of the slope. Fairhurst are not aware of any reported issues to MDC and the garden herrace fencing remained in situ as agreed. No increase in risk has been determined from the recent inspection.		
If residents see or hear anything associated with the cliff face, please call 01623 463 050 to report this to the Council.		
Photographs included overleaf.		
Prepared by: C Barber Technical Manager, Fairhu	rst	Date: 6/12/2019
Distribution:		
Mansfield District Council – James Biddlestone		


For distribution to affected residents on Stone Bank and Bank End Close.



Photograph 1: Looking along the southern flank of the quarry to the south west corner




Photograph 2: Previous failure scar




Photograph 3: Looking west to the south west quarry corner



Photograph 4: Looking at western flank and previous failure scar



Photograph 5 : Looking north to the end of Unit 8. Debris from small failure reported on the 24^{th} November 2019



Photograph 6: Looking to the south, towards the south west corner from the end of Unit 8