

FH Reference: 125592	Project : Berryhill Landslip Remedial Works	Date of Site Visit: 30/01/2020

Mansfield District Council (MDC) have appointed Fairhurst to undertake regular site inspections of the quarry wall between completion of the emergency response works (w/e 24th November 2019) and the commencement of the permanent works in this portion of the quarry in early 2020.

During a recent inspection on Thursday 30th January 2020, the weather was overcast an dry.


A photographic record of the quarry has been collated and is being updated on inspection and no obvious visible changes have been noted from the previous site visit (20/01/2020). No further noticeable debris was noted in the rock trap at the toe of the slope. Fairhurst are not aware of any reported issues to MDC and the garden heras fencing remained in situ as agreed. No increase in risk has been determined from the recent inspection.

If residents see or hear anything associated with the cliff face, please call 01623 463 050 to report this to the Council.

Photographs included overleaf.

Prepared by:	Date:
Clare Barber	30/01/2020
Technical Manager, Fairhurst	
Distribution:	
Mansfield District Council – James Biddlestone	
For distribution to affected residents on Stone Bank and Bank End Close.	






Photograph 1 : Looking along the southern flank of the quarry to the south west corner (Image taken on 30/01/2020)

FAIRHURST




SITE INSPECTION - RESIDENTS MEMO





Photograph 3 : Rock trap between bund and quarry wall to rear of Plot 90 (Image taken on 30/01/2020)





Photograph 4 : Area of previous small block failure at Unit 8 (Image taken 30/01/2020)